

Tel (028) 9060 7200 Fax (028) 9060 7399

Project Title:

TYRONE TO CAVAN INTERCONNECTOR



LEGEND

Site Specific Layers

Associated Works Planning Application Boundary

Proposed Substation Site

Substation Base

Tower Foundations

Access Track Proposed Stone

Proposed Temporary Access Track

Existing 275kV Overhead

Bat Activity Flight Line

Soprano Pipistrelle

Bat Activity Point

Common Pipistrelle

Soprano Pipistrelle

Leisler's Bat

Walked Transect (May 2019)

*Note: Areas not accessed represent those areas where land access was refused / the landowner was unable to be contacted or a health & safety hazard was present.

*Note: These maps only show the areas where a bat survey was carried out. Therefore, the entire overhead line route will not be shown on this series of maps.

AECOM Internal Project No:

Drawing Title:

FIGURE 7.3 **BAT ACTIVITY 2019** SHEET 1 OF 21

Scale at A3: 1:5,000

Drawing No:

60320996/2019/BATACT1 Drawn: Chk'd: App'd: Date:



Tel (028) 9060 7200 Fax (028) 9060 7399

Project Title:

TYRONE TO CAVAN INTERCONNECTOR



LEGEND

Site Specific Layers

Associated Works

Planning Application Boundary **Tower Foundations**

Access Track Proposed

Proposed Temporary Access Track

*Land Not Accessed

Bat Activity Flight Line

Bat Activity Point

Common Pipistrelle Soprano Pipistrelle

Leisler's Bat

Walked Transect (May

*Note: Areas not accessed represent those areas where land access was refused / the landowner was unable to be contacted or a health
& safety hazard was present.

*Note: These maps only show the areas where a bat survey was carried out. Therefore, the entire overhead line route will not be shown on this series of maps.

AECOM Internal Project No:

60320996

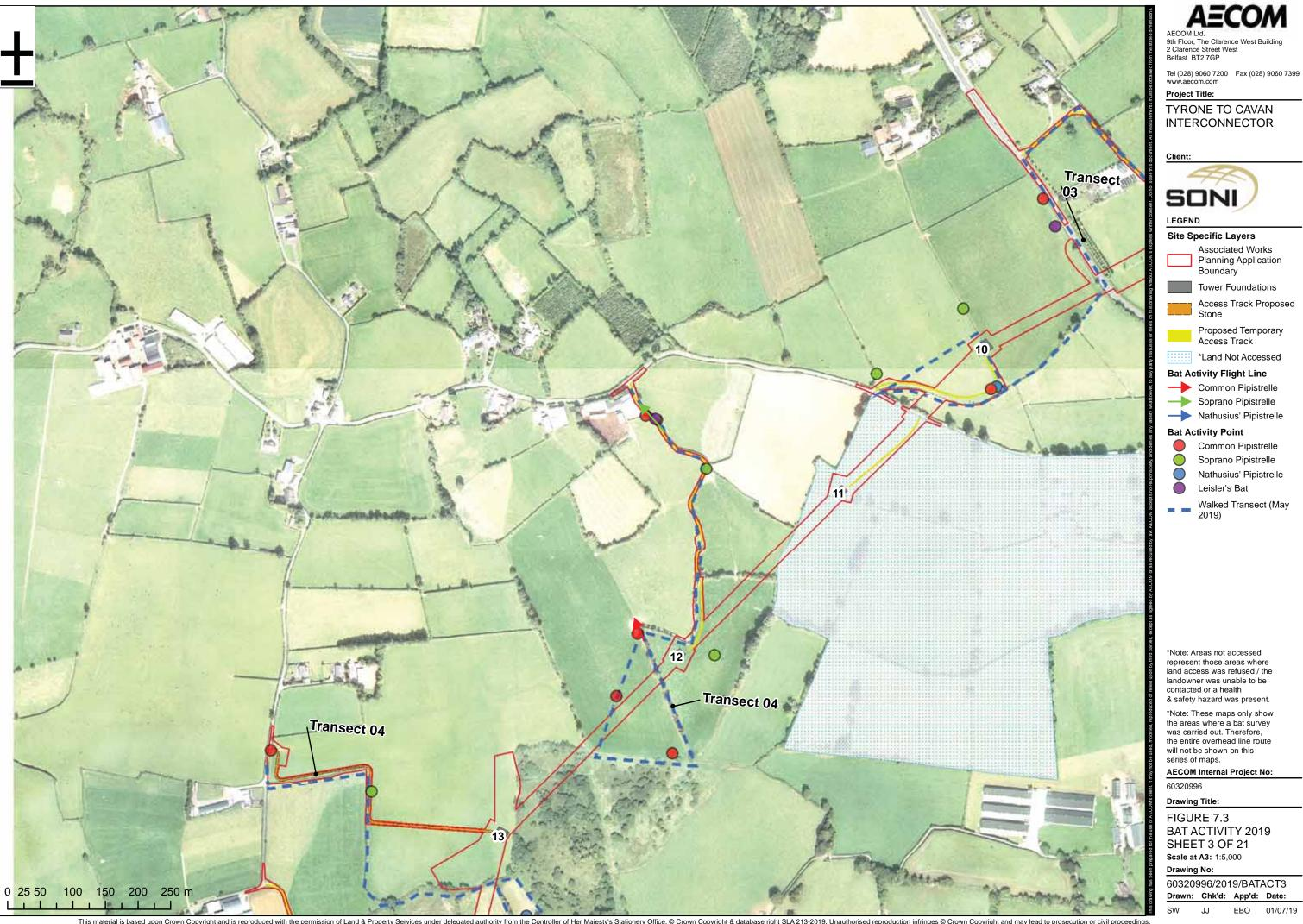
Drawing Title:

FIGURE 7.3 **BAT ACTIVITY 2019** SHEET 2 OF 21

Scale at A3: 1:5,000

Drawing No:

60320996/2019/BATACT2 Drawn: Chk'd: App'd: Date:



This material is based upon Crown Copyright and is reproduced with the permission of Land & Property Services under delegated authority from the Controller of Her Majesty's Stationery Office, © Crown Copyright & database right SLA 213-2019. Unauthorised reproduction infringes © Crown Copyright and may lead to prosecution or civil proceedings.

TYRONE TO CAVAN INTERCONNECTOR



Planning Application Boundary

Tower Foundations

Access Track Proposed

Proposed Temporary Access Track

*Land Not Accessed

Common Pipistrelle

Common Pipistrelle Soprano Pipistrelle

Leisler's Bat

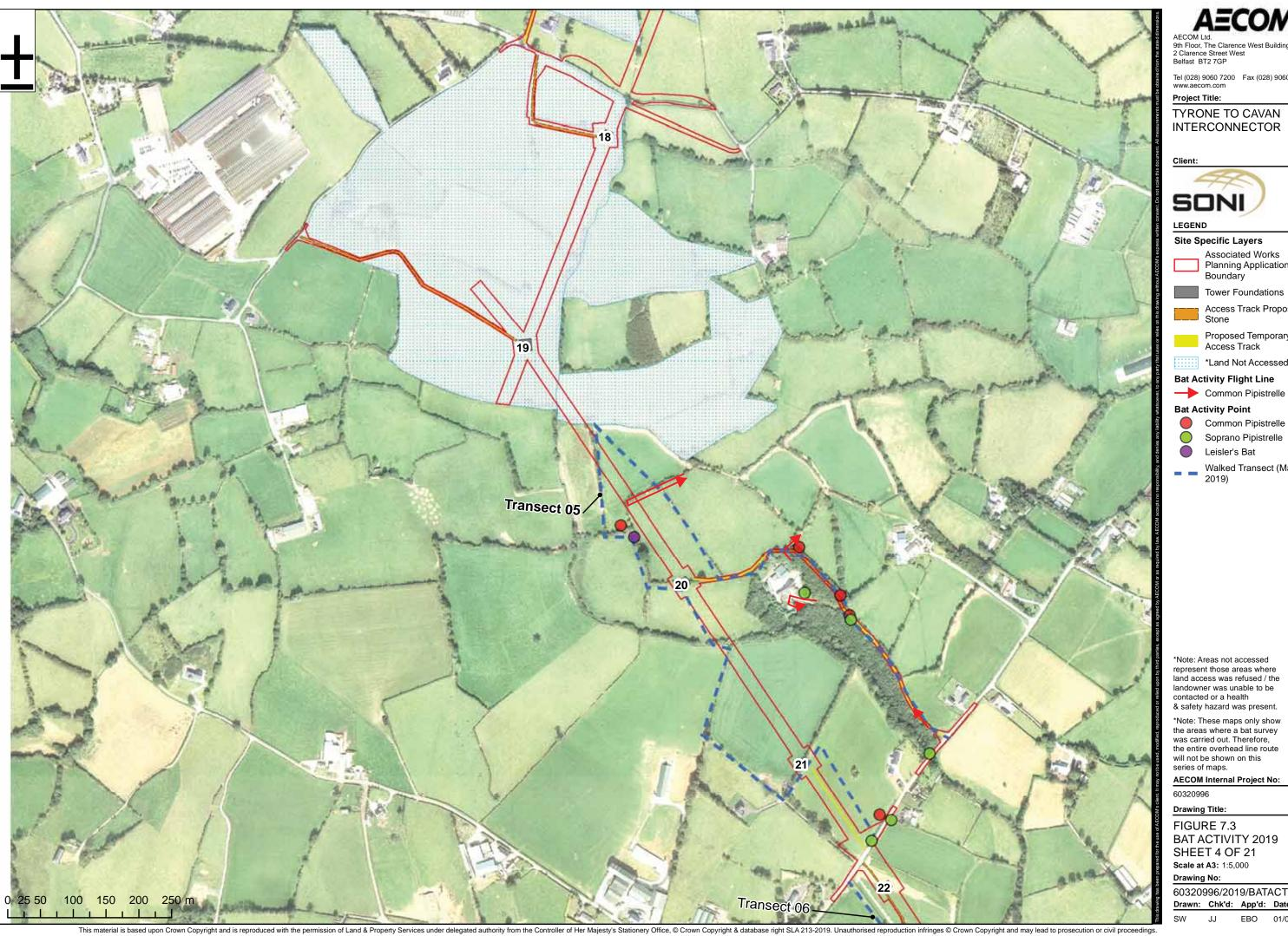
*Note: Areas not accessed represent those areas where land access was refused / the landowner was unable to be contacted or a health
& safety hazard was present.

the areas where a bat survey was carried out. Therefore, the entire overhead line route will not be shown on this

AECOM Internal Project No:

BAT ACTIVITY 2019

60320996/2019/BATACT3



Tel (028) 9060 7200 Fax (028) 9060 7399 www.aecom.com

Project Title:

TYRONE TO CAVAN INTERCONNECTOR



LEGEND

Site Specific Layers

Associated Works Planning Application

Boundary

Access Track Proposed

Proposed Temporary Access Track

*Land Not Accessed

Bat Activity Flight Line

Bat Activity Point Common Pipistrelle

Soprano Pipistrelle

Leisler's Bat

Walked Transect (May 2019)

*Note: Areas not accessed represent those areas where land access was refused / the landowner was unable to be contacted or a health
& safety hazard was present.

*Note: These maps only show the areas where a bat survey was carried out. Therefore, the entire overhead line route will not be shown on this series of maps.

AECOM Internal Project No:

60320996

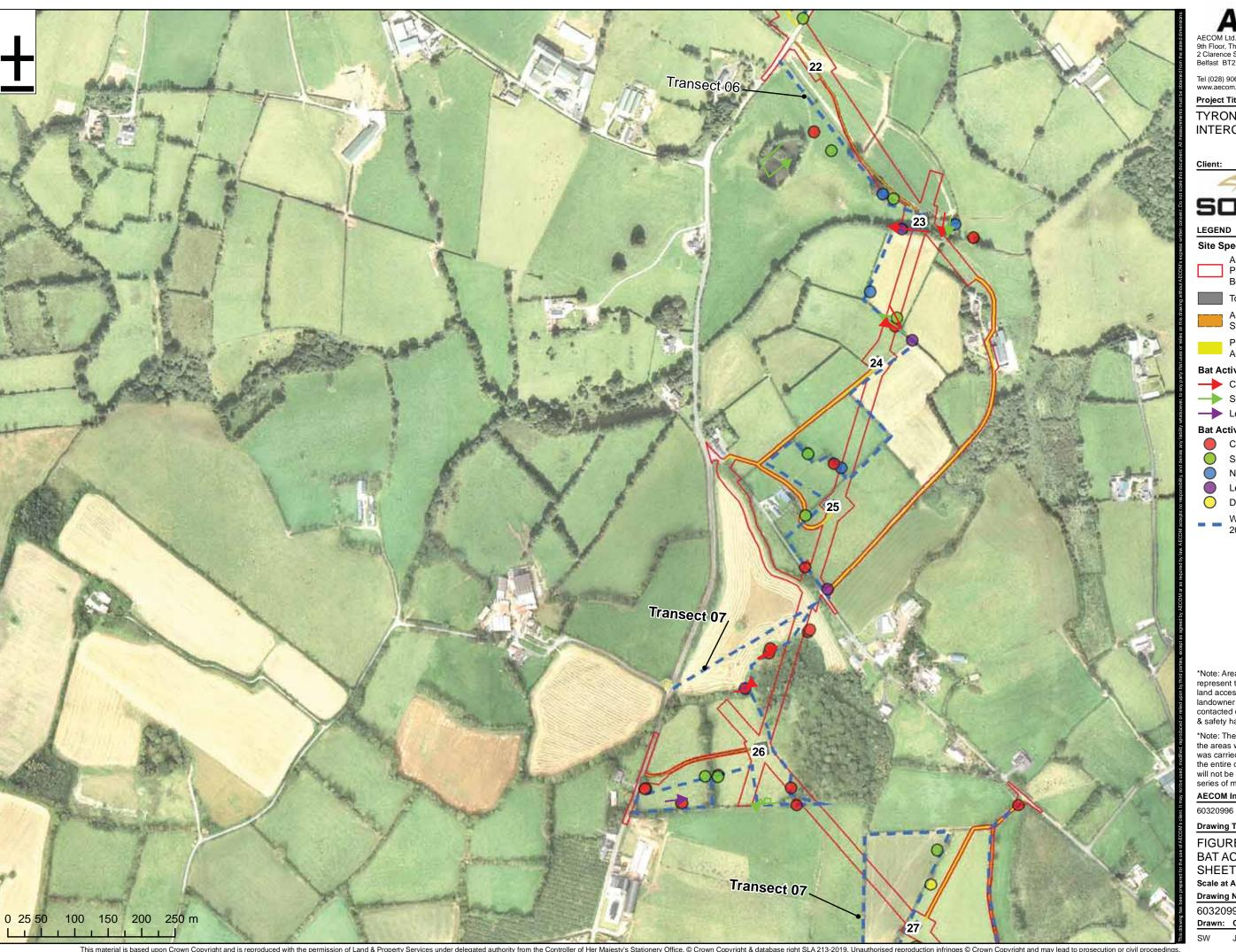
Drawing Title:

FIGURE 7.3 **BAT ACTIVITY 2019**

Scale at A3: 1:5,000

Drawing No:

60320996/2019/BATACT4 Drawn: Chk'd: App'd: Date:



Tel (028) 9060 7200 Fax (028) 9060 7399 www.aecom.com

Project Title:

TYRONE TO CAVAN INTERCONNECTOR



LEGEND

Site Specific Layers

Associated Works Planning Application Boundary

Tower Foundations

Access Track Proposed

Proposed Temporary Access Track

Bat Activity Flight Line

Common Pipistrelle

Soprano Pipistrelle

Leisler's Bat

Bat Activity Point

Common Pipistrelle

Soprano Pipistrelle Nathusius' Pipistrelle

Leisler's Bat

Daubenton's Bat

Walked Transect (May 2019)

*Note: Areas not accessed represent those areas where land access was refused / the landowner was unable to be contacted or a health
& safety hazard was present.

*Note: These maps only show the areas where a bat survey was carried out. Therefore, the entire overhead line route will not be shown on this series of maps.

AECOM Internal Project No:

Drawing Title:

FIGURE 7.3 **BAT ACTIVITY 2019** SHEET 5 OF 21

Scale at A3: 1:5,000

Drawing No:

60320996/2019/BATACT5 Drawn: Chk'd: App'd: Date:



Tel (028) 9060 7200 Fax (028) 9060 7399 www.aecom.com

Project Title:

TYRONE TO CAVAN INTERCONNECTOR



LEGEND

Site Specific Layers

Associated Works Planning Application Boundary

Tower Foundations

Access Track Proposed Proposed Temporary

Access Track

*Land Not Accessed

Bat Activity Point

Common Pipistrelle

Soprano Pipistrelle Daubenton's Bat

Walked Transect (May

*Note: Areas not accessed represent those areas where land access was refused / the landowner was unable to be contacted or a health
& safety hazard was present.

*Note: These maps only show the areas where a bat survey was carried out. Therefore, the entire overhead line route will not be shown on this series of maps.

AECOM Internal Project No:

60320996

Drawing Title:

FIGURE 7.3 **BAT ACTIVITY 2019** SHEET 6 OF 21

Scale at A3: 1:5,000

JJ

Drawing No:

60320996/2019/BATACT6

Drawn: Chk'd: App'd: Date:



Tel (028) 9060 7200 Fax (028) 9060 7399 www.aecom.com

Project Title:

TYRONE TO CAVAN INTERCONNECTOR



LEGEND

Site Specific Layers

Associated Works Planning Application Boundary

Tower Foundations

Access Track Proposed Proposed Temporary

Access Track *Land Not Accessed

Common Pipistrelle

Common Pipistrelle

Soprano Pipistrelle

Leisler's Bat

Walked Transect (May

2019)

*Note: Areas not accessed represent those areas where land access was refused / the landowner was unable to be contacted or a health & safety hazard was present.

*Note: These maps only show the areas where a bat survey was carried out. Therefore, the entire overhead line route will not be shown on this series of maps.

AECOM Internal Project No:

60320996

Drawing Title:

FIGURE 7.3 **BAT ACTIVITY 2019** SHEET 7 OF 21

Scale at A3: 1:5,000

Drawing No:

60320996/2019/BATACT7

Drawn: Chk'd: App'd: Date:

Tel (028) 9060 7200 Fax (028) 9060 7399 www.aecom.com

Project Title:

TYRONE TO CAVAN INTERCONNECTOR



LEGEND

Site Specific Layers

Associated Works Planning Application Boundary

Tower Foundations

Access Track Proposed **Proposed Temporary**

Access Track *Land Not Accessed

Bat Activity Flight Line

Soprano Pipistrelle

Bat Activity Point

Common Pipistrelle Soprano Pipistrelle

Nathusius' Pipistrelle

Leisler's Bat

Walked Transect (May 2019)

*Note: Areas not accessed represent those areas where land access was refused / the landowner was unable to be contacted or a health
& safety hazard was present.

*Note: These maps only show the areas where a bat survey was carried out. Therefore, the entire overhead line route will not be shown on this series of maps.

AECOM Internal Project No:

60320996

Drawing Title:

FIGURE 7.3 **BAT ACTIVITY 2019** SHEET 8 OF 21

Scale at A3: 1:5,000

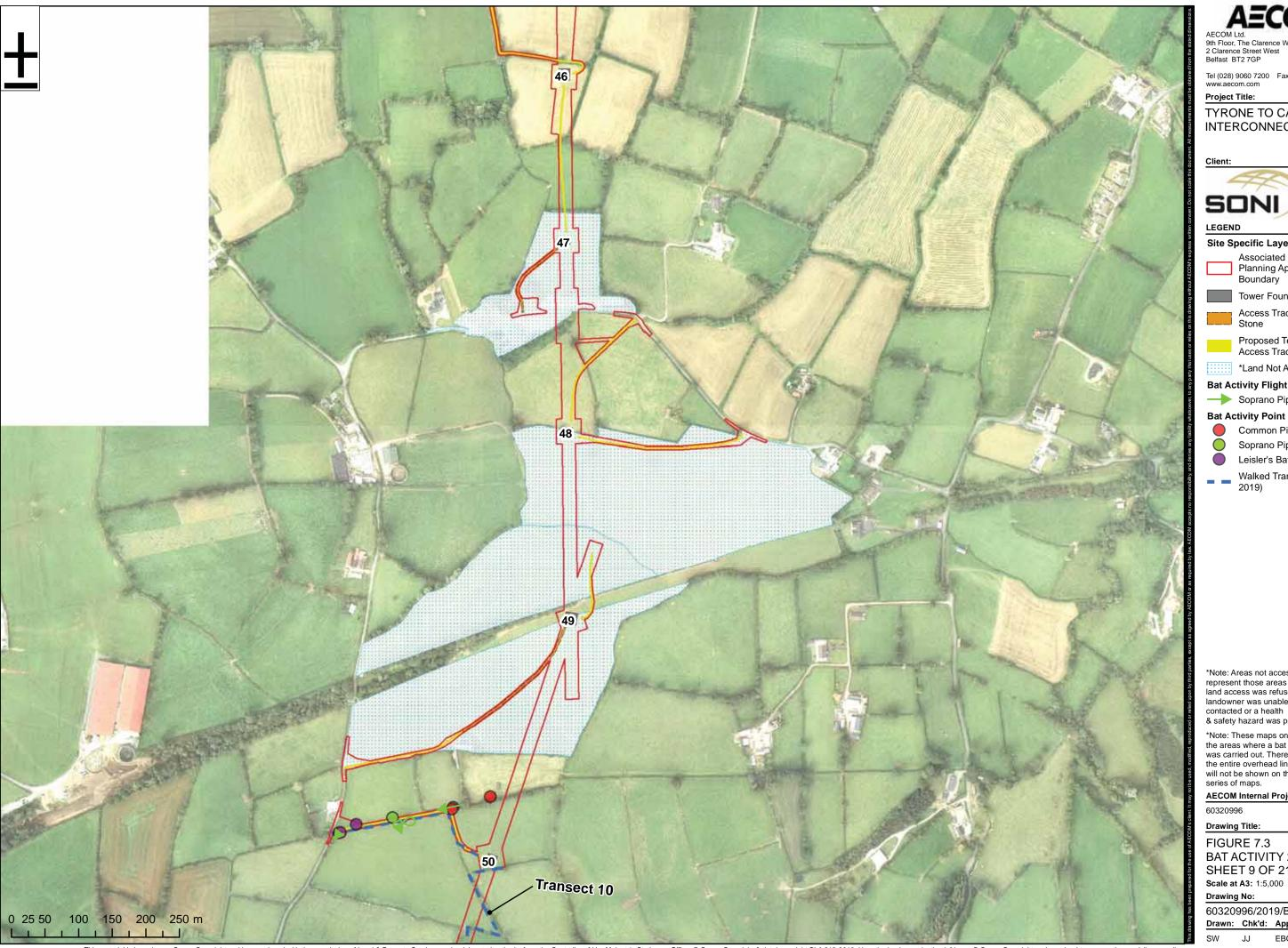
Drawing No:

60320996/2019/BATACT8 Drawn: Chk'd: App'd: Date:

EBO

46

0 25 50 100 150 200 250 m



Tel (028) 9060 7200 Fax (028) 9060 7399 www.aecom.com

Project Title:

TYRONE TO CAVAN INTERCONNECTOR



LEGEND

Site Specific Layers

Associated Works Planning Application Boundary

Tower Foundations

Access Track Proposed Proposed Temporary

Access Track *Land Not Accessed

Bat Activity Flight Line

Soprano Pipistrelle

Common Pipistrelle

Soprano Pipistrelle

Leisler's Bat

Walked Transect (May 2019)

*Note: Areas not accessed represent those areas where land access was refused / the landowner was unable to be contacted or a health
& safety hazard was present.

*Note: These maps only show the areas where a bat survey was carried out. Therefore, the entire overhead line route will not be shown on this series of maps.

AECOM Internal Project No:

60320996

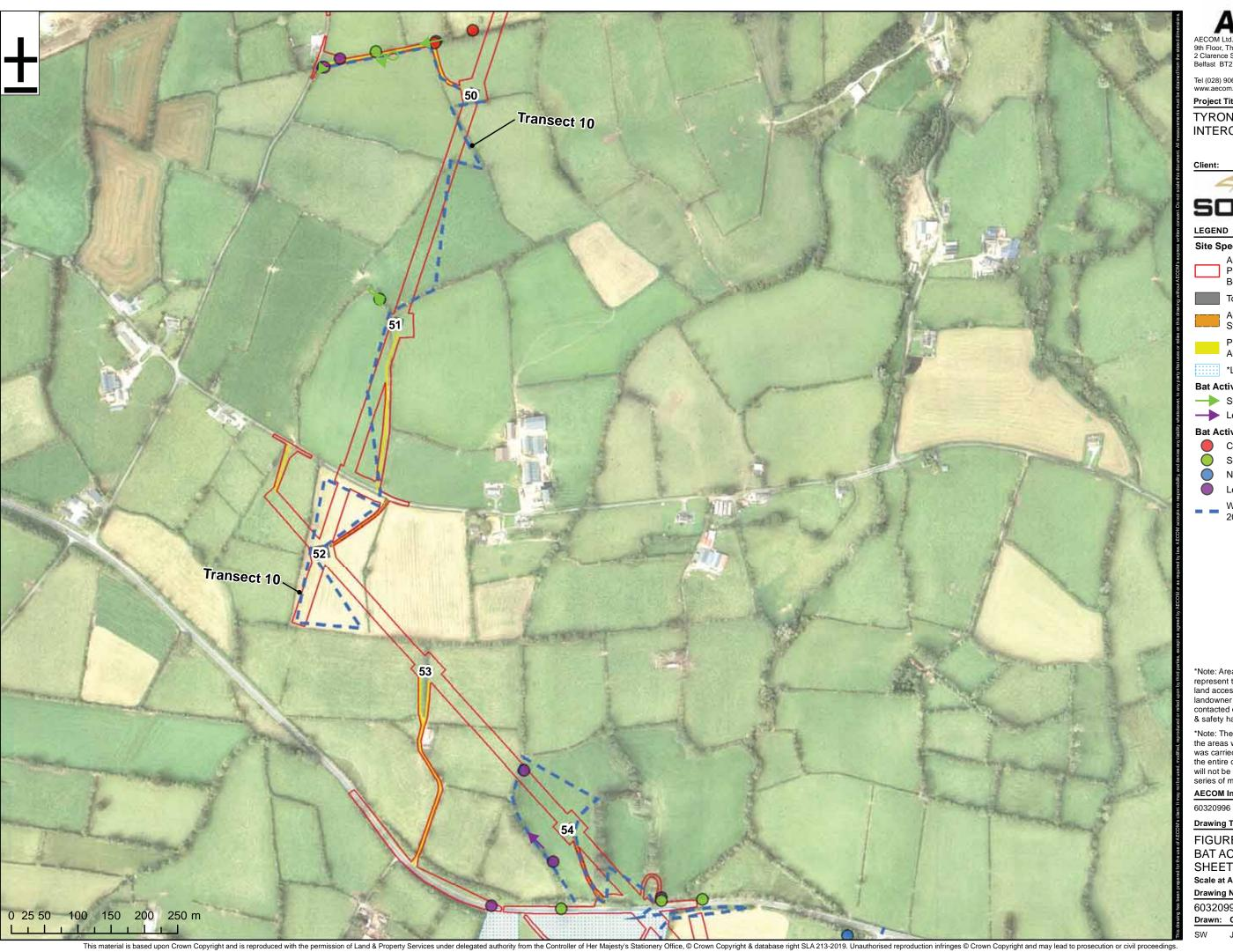
Drawing Title:

FIGURE 7.3 **BAT ACTIVITY 2019** SHEET 9 OF 21

Scale at A3: 1:5,000

Drawing No:

60320996/2019/BATACT9 Drawn: Chk'd: App'd: Date:



Tel (028) 9060 7200 Fax (028) 9060 7399

Project Title:

TYRONE TO CAVAN INTERCONNECTOR



LEGEND

Site Specific Layers

Associated Works Planning Application Boundary

Tower Foundations

Access Track Proposed

Proposed Temporary Access Track

*Land Not Accessed

Bat Activity Flight Line

Soprano Pipistrelle Leisler's Bat

Bat Activity Point

Common Pipistrelle

Soprano Pipistrelle Nathusius' Pipistrelle

Leisler's Bat

Walked Transect (May 2019)

*Note: Areas not accessed represent those areas where land access was refused / the landowner was unable to be contacted or a health & safety hazard was present.

*Note: These maps only show the areas where a bat survey was carried out. Therefore, the entire overhead line route will not be shown on this series of maps.

AECOM Internal Project No:

Drawing Title:

FIGURE 7.3 **BAT ACTIVITY 2019** SHEET 10 OF 21

Scale at A3: 1:5,000

Drawing No:

60320996/2019/BATACT10

Drawn: Chk'd: App'd: Date: EBO JJ



Tel (028) 9060 7200 Fax (028) 9060 7399 www.aecom.com

Project Title:

TYRONE TO CAVAN INTERCONNECTOR



LEGEND

Site Specific Layers

Associated Works Planning Application Boundary

Tower Foundations

Access Track Proposed

Proposed Temporary Access Track

*Land Not Accessed

Bat Activity Point

Common Pipistrelle

Soprano Pipistrelle

Nathusius' Pipistrelle

Leisler's Bat

Walked Transect (May 2019)

*Note: Areas not accessed represent those areas where land access was refused / the landowner was unable to be contacted or a health & safety hazard was present.

*Note: These maps only show the areas where a bat survey was carried out. Therefore, the entire overhead line route will not be shown on this series of maps.

AECOM Internal Project No:

Drawing Title:

FIGURE 7.3 **BAT ACTIVITY 2019 SHEET 11 OF 21**

Scale at A3: 1:5,000

Drawing No:

60320996/2019/BATACT11

Drawn: Chk'd: App'd: Date:



Tel (028) 9060 7200 Fax (028) 9060 7399 www.aecom.com

Project Title:

TYRONE TO CAVAN INTERCONNECTOR



LEGEND

Site Specific Layers

Associated Works Planning Application Boundary

Tower Foundations

Access Track Proposed

Proposed Temporary Access Track

Bat Activity Flight Line

Soprano Pipistrelle **Bat Activity Point**

Common Pipistrelle

Soprano Pipistrelle

Nathusius' Pipistrelle

Brown Long-Eared Bat

Walked Transect (May

*Note: Areas not accessed represent those areas where land access was refused / the landowner was unable to be contacted or a health & safety hazard was present.

*Note: These maps only show the areas where a bat survey was carried out. Therefore, the entire overhead line route will not be shown on this series of maps.

AECOM Internal Project No:

Drawing Title:

FIGURE 7.3 **BAT ACTIVITY 2019** SHEET 12 OF 21

Scale at A3: 1:5,000

Drawing No:

60320996/2019/BATACT12 Drawn: Chk'd: App'd: Date:

EBO JJ



Tel (028) 9060 7200 Fax (028) 9060 7399 www.aecom.com

Project Title:

TYRONE TO CAVAN INTERCONNECTOR



LEGEND

Site Specific Layers

Associated Works Planning Application Boundary

Tower Foundations

Access Track Proposed

Proposed Temporary Access Track

*Land Not Accessed

Bat Activity Flight Line

Common Pipistrelle Soprano Pipistrelle

Bat Activity Point

Common Pipistrelle

Soprano Pipistrelle Nathusius' Pipistrelle

Leisler's Bat

Brown Long-Eared Bat

Walked Transect (May 2019)

*Note: Areas not accessed represent those areas where land access was refused / the landowner was unable to be contacted or a health
& safety hazard was present.

*Note: These maps only show the areas where a bat survey was carried out. Therefore, the entire overhead line route will not be shown on this series of maps.

AECOM Internal Project No:

60320996

Drawing Title:

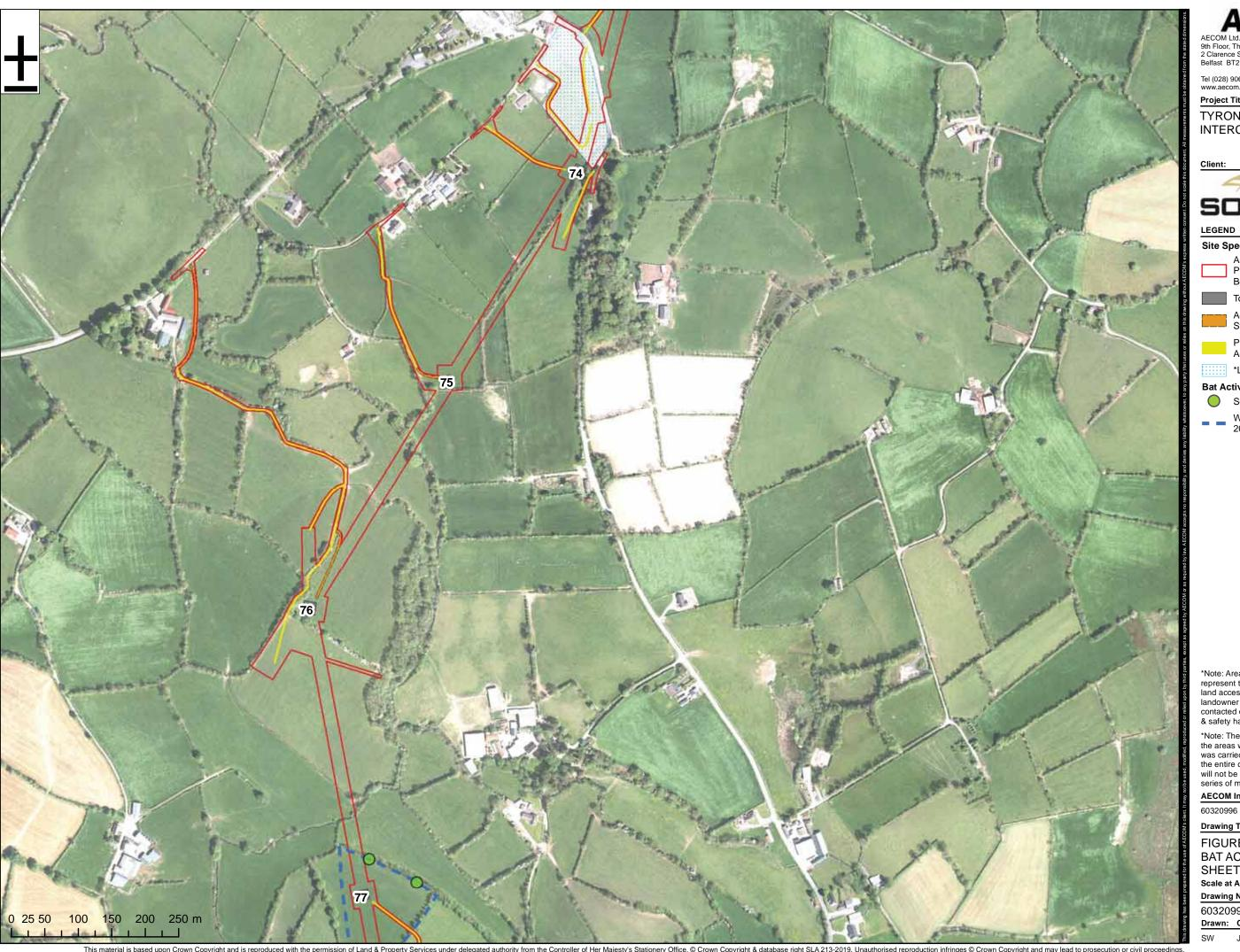
FIGURE 7.3 **BAT ACTIVITY 2019** SHEET 13 OF 21

Scale at A3: 1:5,000

Drawing No:

60320996/2019/BATACT13

Drawn: Chk'd: App'd: Date:



Tel (028) 9060 7200 Fax (028) 9060 7399 www.aecom.com

Project Title:

TYRONE TO CAVAN INTERCONNECTOR



LEGEND

Site Specific Layers

Associated Works Planning Application

Boundary Tower Foundations

Access Track Proposed

Proposed Temporary Access Track

*Land Not Accessed

Bat Activity Point

Soprano Pipistrelle

Walked Transect (May 2019)

*Note: Areas not accessed represent those areas where land access was refused / the landowner was unable to be contacted or a health
& safety hazard was present.

*Note: These maps only show the areas where a bat survey was carried out. Therefore, the entire overhead line route will not be shown on this series of maps.

AECOM Internal Project No:

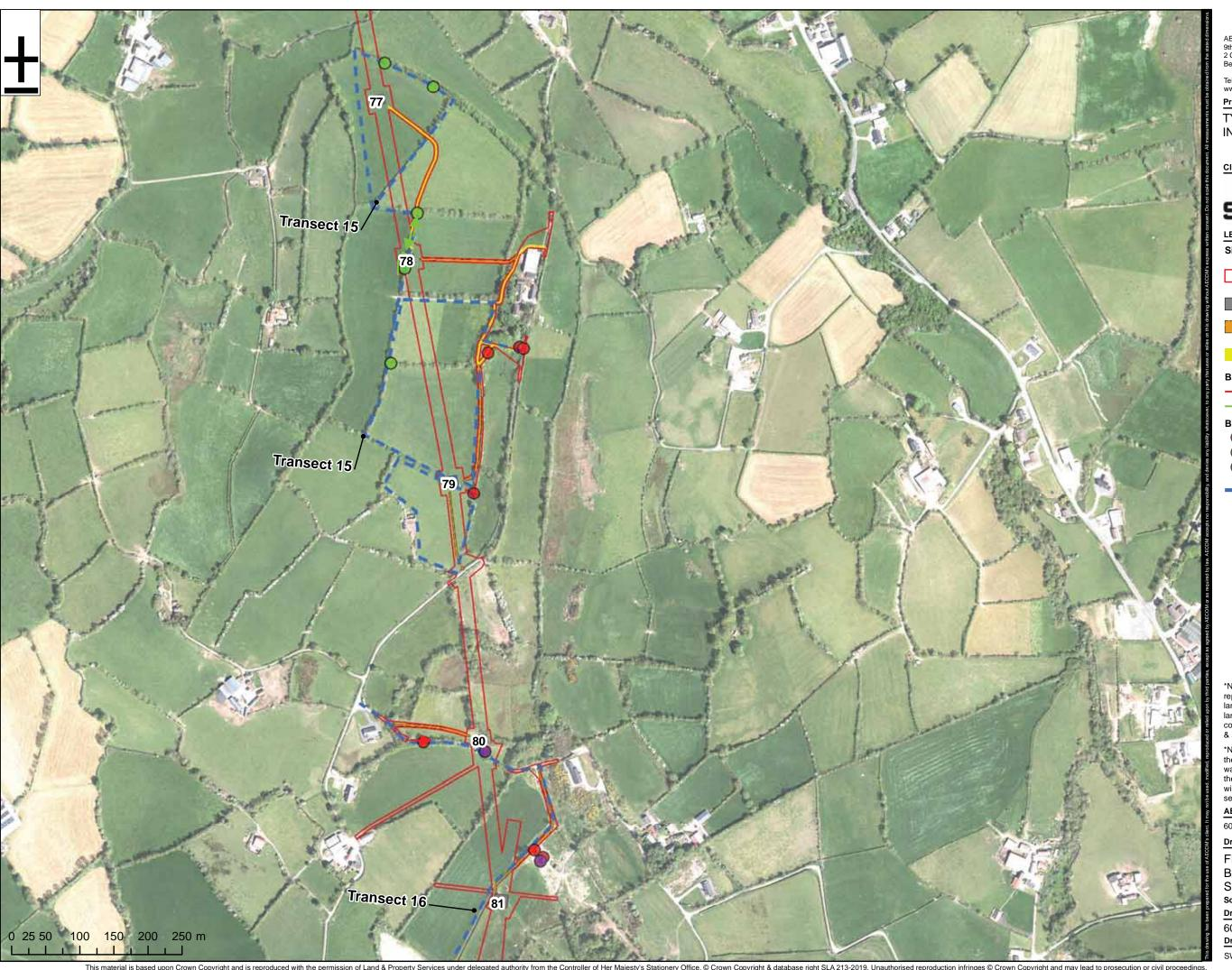
Drawing Title:

FIGURE 7.3 **BAT ACTIVITY 2019 SHEET 14 OF 21**

Scale at A3: 1:5,000

Drawing No:

60320996/2019/BATACT14 Drawn: Chk'd: App'd: Date:



Tel (028) 9060 7200 Fax (028) 9060 7399 www.aecom.com

Project Title:

TYRONE TO CAVAN INTERCONNECTOR



LEGEND

Site Specific Layers

Associated Works Planning Application Boundary

Tower Foundations

Access Track Proposed

Proposed Temporary Access Track

Bat Activity Flight Line

Common Pipistrelle

Soprano Pipistrelle

Bat Activity Point

Common Pipistrelle Soprano Pipistrelle

Leisler's Bat

Walked Transect (May 2019)

*Note: Areas not accessed represent those areas where land access was refused / the landowner was unable to be contacted or a health & safety hazard was present.

*Note: These maps only show the areas where a bat survey was carried out. Therefore, the entire overhead line route will not be shown on this series of maps.

AECOM Internal Project No:

60320996

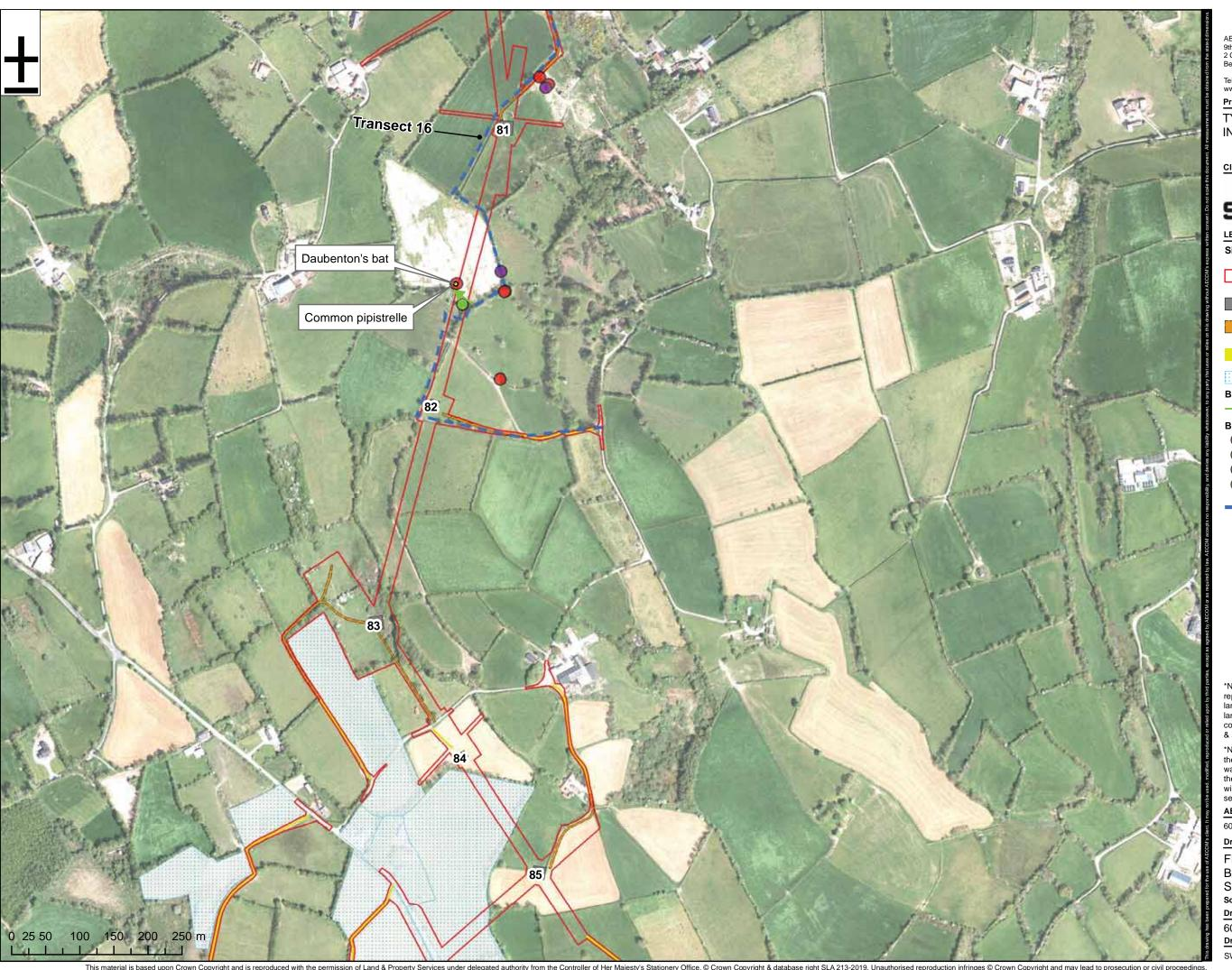
Drawing Title:

FIGURE 7.3 **BAT ACTIVITY 2019 SHEET 15 OF 21**

Scale at A3: 1:5,000

Drawing No:

60320996/2019/BATACT15 Drawn: Chk'd: App'd: Date:



Tel (028) 9060 7200 Fax (028) 9060 7399

Project Title:

TYRONE TO CAVAN INTERCONNECTOR



LEGEND

Site Specific Layers

Associated Works Planning Application

Boundary Tower Foundations

Access Track Proposed

Proposed Temporary Access Track

*Land Not Accessed

Bat Activity Flight Line Soprano Pipistrelle

Bat Activity Point Common Pipistrelle

Soprano Pipistrelle

Leisler's Bat

Daubenton's Bat

Walked Transect (May 2019)

*Note: Areas not accessed represent those areas where land access was refused / the landowner was unable to be contacted or a health
& safety hazard was present.

*Note: These maps only show the areas where a bat survey was carried out. Therefore, the entire overhead line route will not be shown on this series of maps.

AECOM Internal Project No:

60320996

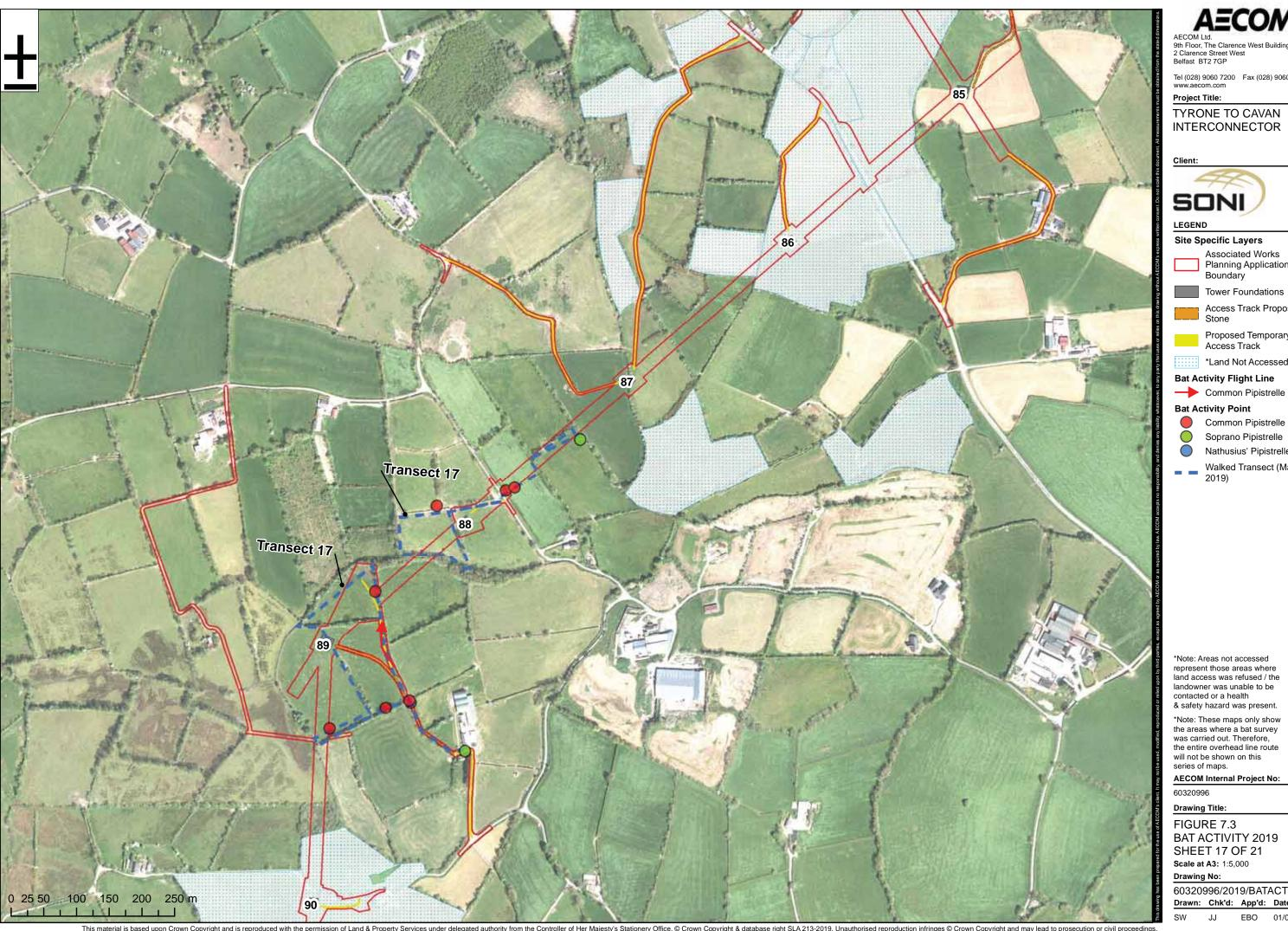
Drawing Title:

FIGURE 7.3 **BAT ACTIVITY 2019** SHEET 16 OF 21

Scale at A3: 1:5,000

Drawing No:

60320996/2019/BATACT16 Drawn: Chk'd: App'd: Date:



Tel (028) 9060 7200 Fax (028) 9060 7399 www.aecom.com

Project Title:

TYRONE TO CAVAN INTERCONNECTOR



LEGEND

Site Specific Layers

Associated Works Planning Application

Boundary

Access Track Proposed

Proposed Temporary Access Track

*Land Not Accessed

Bat Activity Flight Line Common Pipistrelle

Bat Activity Point Common Pipistrelle

Soprano Pipistrelle

Nathusius' Pipistrelle

Walked Transect (May 2019)

*Note: Areas not accessed represent those areas where land access was refused / the landowner was unable to be contacted or a health
& safety hazard was present.

*Note: These maps only show the areas where a bat survey was carried out. Therefore, the entire overhead line route will not be shown on this series of maps.

AECOM Internal Project No:

60320996

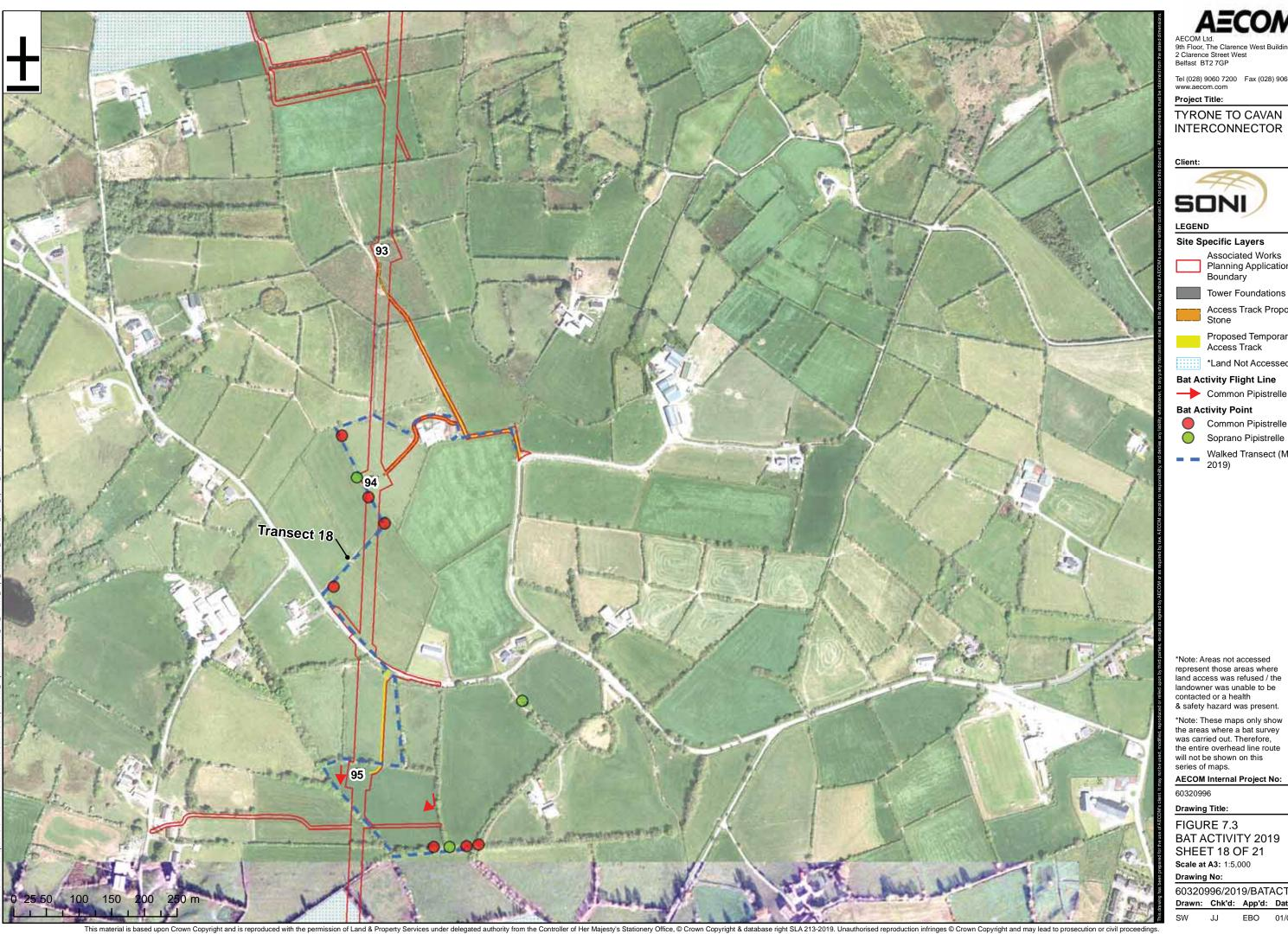
Drawing Title:

FIGURE 7.3 **BAT ACTIVITY 2019** SHEET 17 OF 21

Scale at A3: 1:5,000

Drawing No:

60320996/2019/BATACT17 Drawn: Chk'd: App'd: Date:



Tel (028) 9060 7200 Fax (028) 9060 7399 www.aecom.com

Project Title:

TYRONE TO CAVAN INTERCONNECTOR



LEGEND

Site Specific Layers

Associated Works Planning Application Boundary

Tower Foundations

Access Track Proposed

Proposed Temporary Access Track

*Land Not Accessed

Bat Activity Flight Line

Bat Activity Point

Common Pipistrelle

Soprano Pipistrelle

Walked Transect (May 2019)

*Note: Areas not accessed represent those areas where land access was refused / the landowner was unable to be contacted or a health
& safety hazard was present.

*Note: These maps only show the areas where a bat survey was carried out. Therefore, the entire overhead line route will not be shown on this series of maps.

AECOM Internal Project No:

Drawing Title:

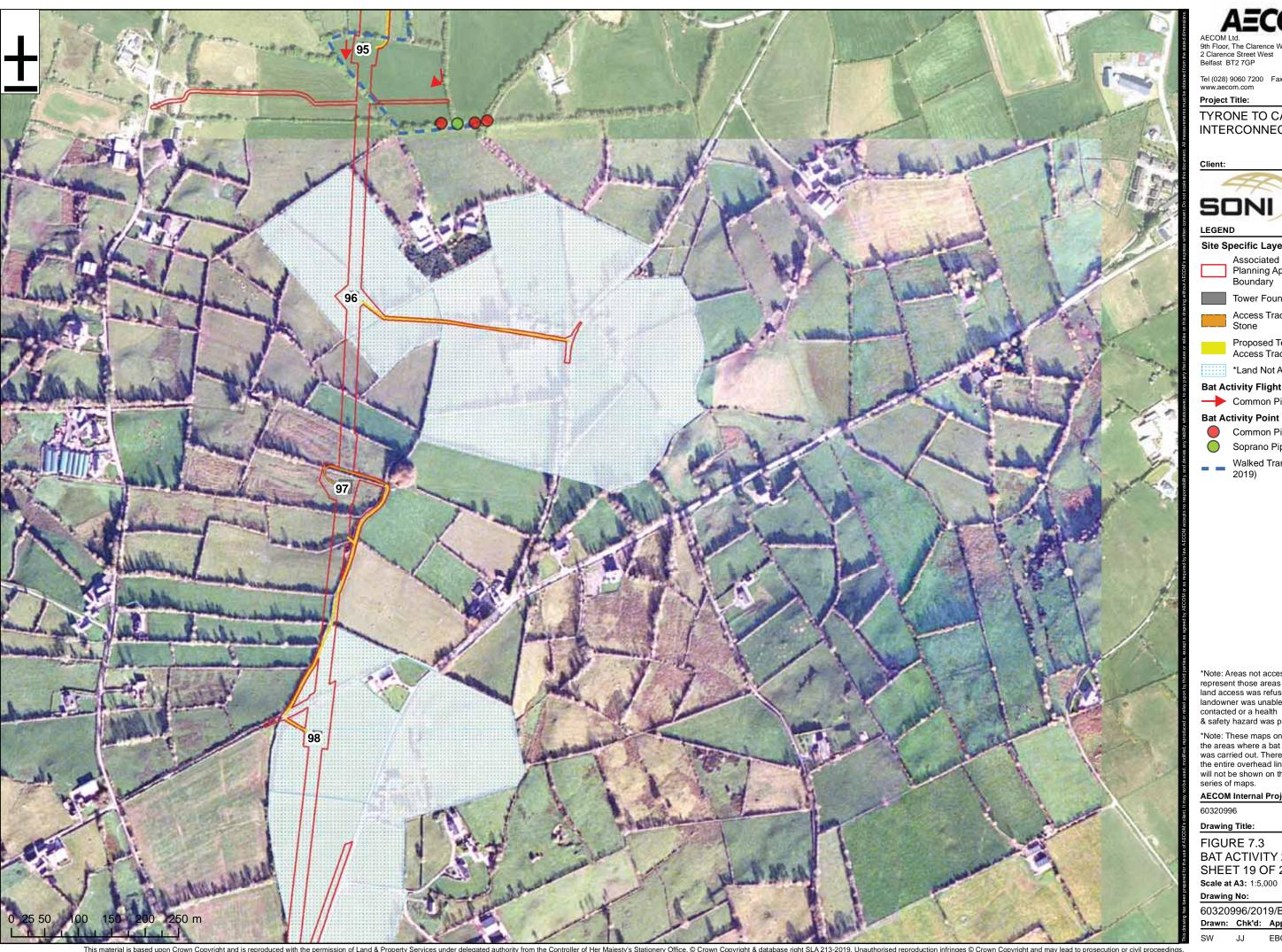
FIGURE 7.3 **BAT ACTIVITY 2019**

Scale at A3: 1:5,000

Drawing No:

60320996/2019/BATACT18

Drawn: Chk'd: App'd: Date: EBO



Tel (028) 9060 7200 Fax (028) 9060 7399 www.aecom.com

Project Title:

TYRONE TO CAVAN INTERCONNECTOR



LEGEND

Site Specific Layers

Associated Works Planning Application Boundary

Tower Foundations

Access Track Proposed

Proposed Temporary

Access Track *Land Not Accessed

Bat Activity Flight Line Common Pipistrelle

Common Pipistrelle

Soprano Pipistrelle

Walked Transect (May

2019)

*Note: Areas not accessed represent those areas where land access was refused / the landowner was unable to be contacted or a health
& safety hazard was present.

*Note: These maps only show the areas where a bat survey was carried out. Therefore, the entire overhead line route will not be shown on this series of maps.

AECOM Internal Project No:

60320996

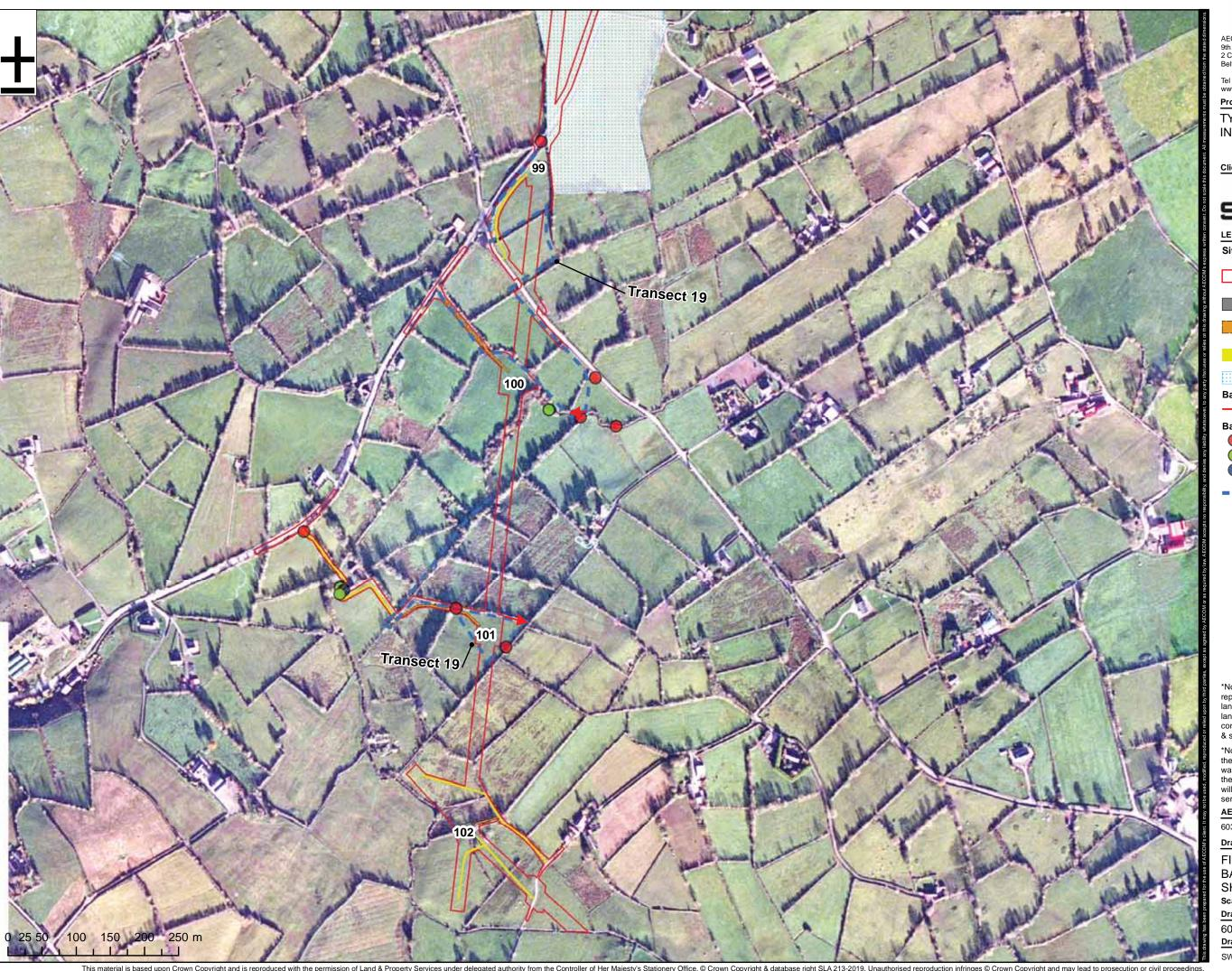
Drawing Title:

FIGURE 7.3 **BAT ACTIVITY 2019** SHEET 19 OF 21

Scale at A3: 1:5,000

Drawing No:

60320996/2019/BATACT19 Drawn: Chk'd: App'd: Date:



Tel (028) 9060 7200 Fax (028) 9060 7399 www.aecom.com

Project Title:

TYRONE TO CAVAN INTERCONNECTOR



LEGEND

Site Specific Layers

Associated Works Planning Application Boundary

Tower Foundations

Access Track Proposed

Proposed Temporary Access Track

*Land Not Accessed **Bat Activity Flight Line**

Common Pipistrelle

Bat Activity Point

Common Pipistrelle

Soprano Pipistrelle

Natterer's Bat

Walked Transect (May 2019)

*Note: Areas not accessed represent those areas where land access was refused / the landowner was unable to be contacted or a health
& safety hazard was present.

*Note: These maps only show the areas where a bat survey was carried out. Therefore, the entire overhead line route will not be shown on this

AECOM Internal Project No:

60320996

Drawing Title:

FIGURE 7.3 **BAT ACTIVITY 2019** SHEET 20 OF 21

Scale at A3: 1:5,000

Drawing No:

60320996/2019/BATACT20 Drawn: Chk'd: App'd: Date:



Tel (028) 9060 7200 Fax (028) 9060 7399 www.aecom.com

Project Title:

TYRONE TO CAVAN INTERCONNECTOR



LEGEND

Site Specific Layers

Associated Works Planning Application Boundary

Tower Foundations

Access Track Proposed

Proposed Temporary Access Track

*Note: Areas not accessed represent those areas where land access was refused / the landowner was unable to be contacted or a health & safety hazard was present.

*Note: These maps only show the areas where a bat survey was carried out. Therefore, the entire overhead line route will not be shown on this

AECOM Internal Project No:

60320996

Drawing Title:

FIGURE 7.3 **BAT ACTIVITY 2019** SHEET 21 OF 21

Scale at A3: 1:5,000

Drawing No:

60320996/2019/BATACT21 Drawn: Chk'd: App'd: Date: